Department of Infrastructure Mapping Service



Historical Mapping

County Series (Ordnance Survey 1st Edition) 1869 Maps

Derived from original 25" to 1 mile scale (1:2500 approx.) mapping

A4 Map

(map area 270mm x 180mm)

Standard printer paper: £7.50

Glossy paper: £12.50

A3 Map

(map area 400mm x 270mm)

Standard printer paper: £12.50

Glossy paper: £20.00

A2 Map

(map area 500mm x 400mm)

Standard printer paper: £20.00

Glossy paper: £40.00

A1 Map

(map area 800mm x 400mm)

Standard printer paper: £30.00

Glossy paper: £60.00

A0 Map

(map area 1000mm x 800mm)

Standard printer paper: £40.00

Glossy paper: £80.00

County Series Maps also available in large format photocopy at a cost of £10.00 per sheet

Ordnance Survey Large Scale Series

Partial Island coverage

1:1250 & 1:2500 sales (25" to 1 mile approx.)

Revised to 1980's

Cost per sheet copy (electronic or hard copy): £10.00


Ordnance Survey Six Inch Series

Whole Island Coverage, National Grid Series


1:10,560 (6" to 1 mile)

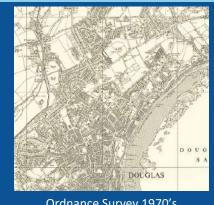
X2 sets (1950's & 1970's)

Cost per sheet copy (electronic or hard copy): £10.00



County Series 1869





Ordnance Survey 1970's

Contact us for orders or enquiries

Email: mapping@gov.im Website: www.gov.im/categories/planning-and-building-control/mapping/ Telephone: 685924