

NOTES

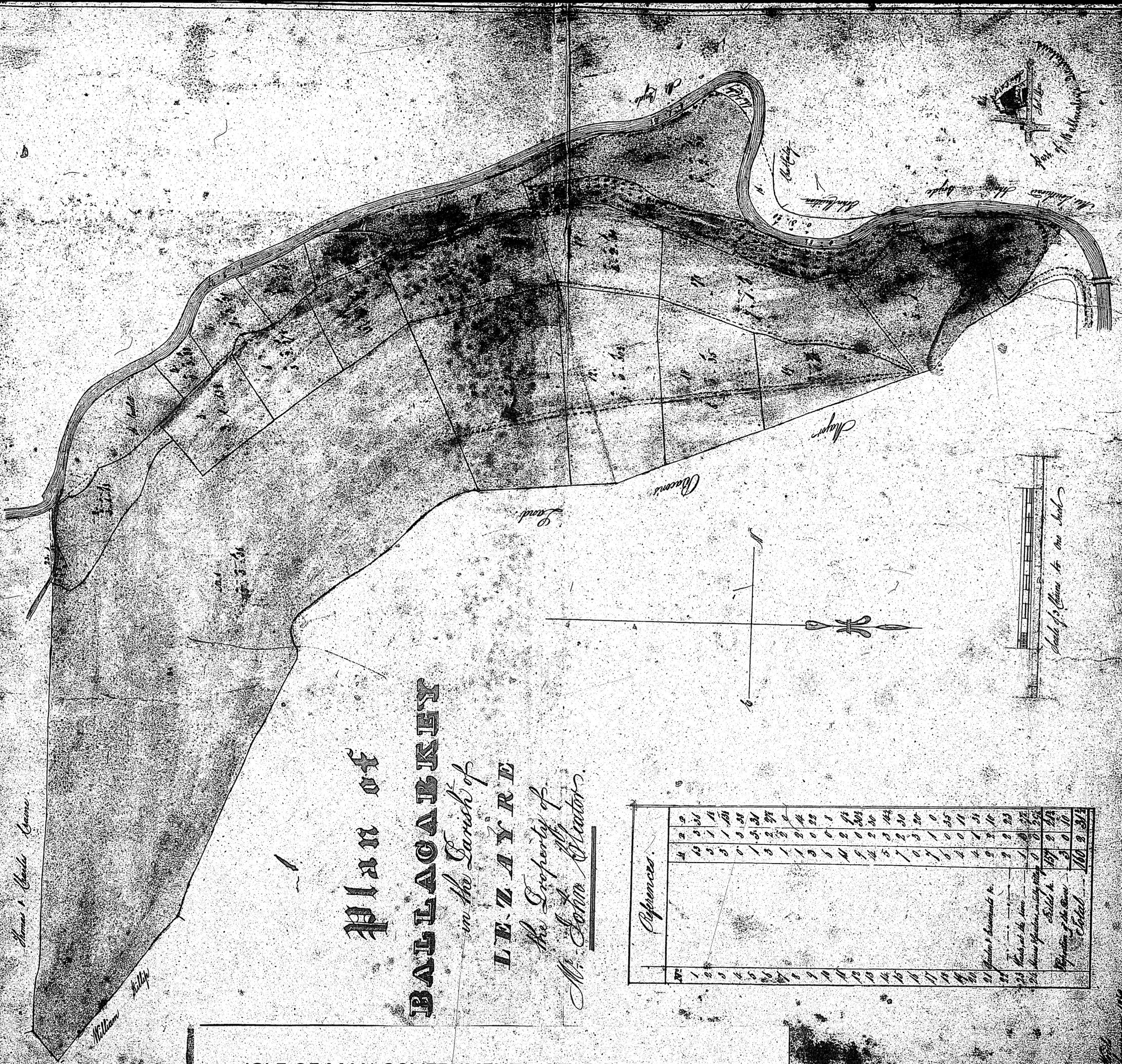
The plans have been filmed in their bound state

This will have caused some image distortion particularly where large plans go into the binding gutter and/or have been folded

Many of the larger plans are damaged

Where plans are coloured this has been noted; 'monochrome' indicates a single ink colour which may be black, brown or blue

START OF VOLUME



**Plan of
BAILIWKYR
in the Parish of**

LEZAYRE

*the Property of
Mr. John Meator.*

References.

1	2	3	4	5	6	7	8	9	10	11	12	13	14	15	16	17	18	19	20	21	22	23	24	25	26	27	28	29	30
1	2	3	4	5	6	7	8	9	10	11	12	13	14	15	16	17	18	19	20	21	22	23	24	25	26	27	28	29	30
21 Garden & Enclosure to																													
22																													
23																													
24																													
25																													
26																													
27																													
28																													
29																													
30																													
Total																													
160 2 3 1/2																													

ISLE OF MAN GOVERNMENT: GENERAL REGISTRY
ASYLUM PLANS: PARISH OF LEZAYRE

Original coloured

1:23

ISLE OF MAN GOVERNMENT: GENERAL REGISTRY
 ASYLUM PLANS: PARISH OF LEZAYRE

Original coloured

1:23

frame 1 of 2





2

ISLE OF MAN GOVERNMENT: GENERAL REGISTRY
ASYLUM PLANS: PARISH OF LEZAYRE

Originals monotone

1:23

Sulby & Middle



A copy of a Survey
of a part of Ballakutta
in the parish of
Lezayre the property
of John Quigley
this the 21st of March 1862

(5)

Contents
of the
Survey
of the
part of
Ballakutta
in the parish
of Lezayre
the property
of John
Quigley
this the
21st of
March 1862

William Quigley

No 221 Little Bush